



Onsite [at] OCAD U, Faculty of Design

²⁰¹⁸ Diagrams of power [Exhibition Catalogue]

Davila, Patricio

Suggested citation:

Davila, Patricio (2018) Diagrams of power [Exhibition Catalogue]. OCAD University, Toronto, Canada. ISBN 978-1-77252-008-8 Available at http://openresearch.ocadu.ca/id/eprint/2891/

Open Research is a publicly accessible, curated repository for the preservation and dissemination of scholarly and creative output of the OCAD University community. Material in Open Research is open access and made available via the consent of the author and/or rights holder on a non-exclusive basis.

The OCAD University Library is committed to accessibility as outlined in the <u>Ontario Human Rights Code</u> and the <u>Accessibility for Ontarians with Disabilities Act (AODA)</u> and is working to improve accessibility of the Open Research Repository collection. If you require an accessible version of a repository item contact us at <u>repository@ocadu.ca</u>.

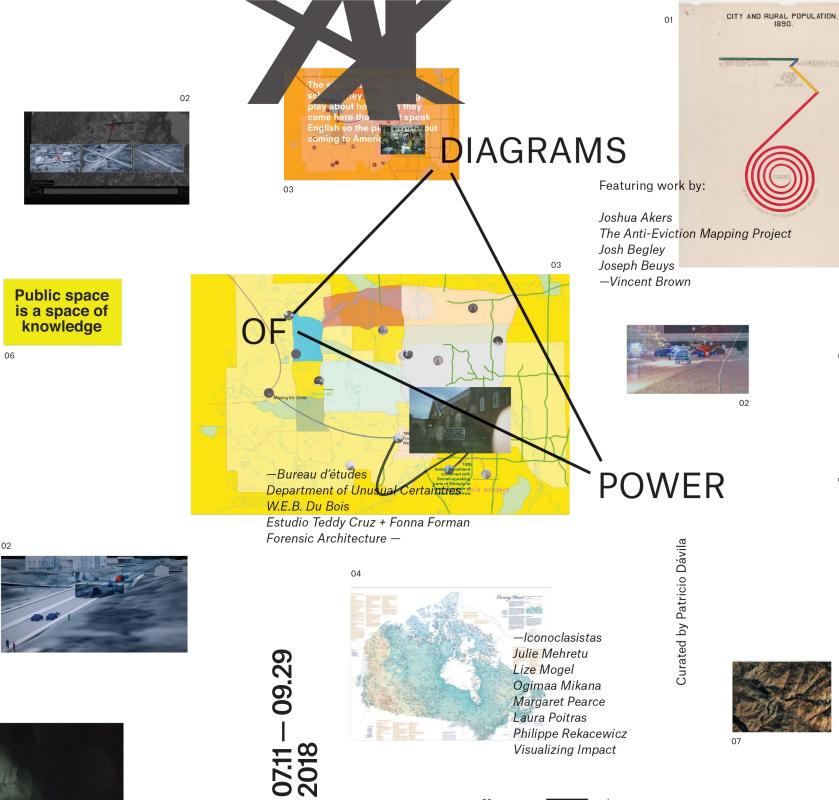




05







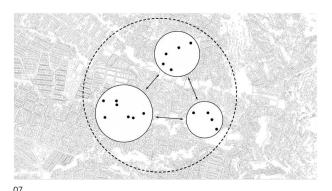
02

O C A D

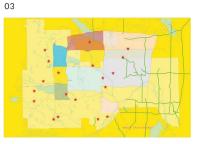






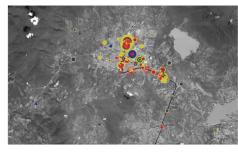








02



Acknowledgements:

Thank you to Janine Marchessault at York University, Ramzi Jaber at Visualizing Impact, Ana Rita Morais at George Brown College, Sara Diamond, Sheila Sampath at The Public, The Walker Art Center, Elke Spitzer, Eliana Macdonald at EcoTrust/Aboriginal Mapping Network, Ali Qadeer, Jay Irizawa, April Xie, Jonathan Silveira, Reza Safaei, Sayeda Akbary, Renzi Guarin, Immony Men, David McIntosh, Jana Macalik, Heather Robson, Leila Talei, Lisa Deanne Smith, Linda Columbus, Francisco Alvarez and of course all of the artists and designers



This publication accompanies the exhibition Diagrams of Power presented at Onsite Gallery, OCAD University, Toronto.

EXHIBITION:

Diagrams of Power July 11 to September 29, 2018 **Onsite Gallery** 199 Richmond St. W. Toronto, Ontario Canada M5V 0H4

PUBLISHER: OCAD University CURATOR/AUTHOR: Patricio Dávila DESIGN: Ali Qadeer and Jay Irizawa BROCHURE DESIGN: Eric Francisco and Paz Pereira PRINTING: The Printing House ISBN: 978-1-77252-008-8 © Onsite Gallery 2018

Cover Images

01. W. E. B. Du Bois, [The Georgia Negro] City and rural population, 1890. Image courtesy of Library of Congress Prints and Photographs Division Washington, D.C., U.S.A.

02. Forensic Architecture, The Ayotzinapa Case: A Cartography of Violence (still), 2017. Video, 18 min. 24 sec.

03. Julie Mehretu, Minneapolis and Saint Paul are East African Cities (still), 2003. Interactive website. Courtesy of the Walker Art Center, Minneapolis, USA

04. Margaret Pearce, Coming Home to Indigenous Place Names in Canada, 2017. Map. Permissions: Alan Corbiere; Delaronde, Hiio and Jordan Engel. "Haudenosaunee Country in Mohawk." The Decolonial Atlas decolonialatlas.wordpress.com/2015/02/04/haudenosaunee-country-in-mohawk-2/. By permission of Hiio Delaronde and Jordan Engel; Kitigan Zibi Anishinabeg; Lippert, Charles and Jordan Engel. "The Great Lakes: An Ojibwe Perspective." The Decolonial Atlas decolonialatlas.wordpress.com/2015/04/14/the-great-lakes-inojibwe-v2/. By permission of the authors; McInnes, Brian. Sounding Thunder: The Stories of Francis Pegahmagabow. Michigan State University Press, 2016. By permission of Brian McInnes. With gratitude to James Dumont and Wasauksing First Nation; Temagami First Nation; Woodland Cultural Centre. Place names from Froman, Frances, Alfred Keye, Lottie Keye & Carrie Dyck. English Cayuga/Cayuga-English Dictionary. Toronto, Ontario: University of Toronto Press; and Mithun, Marianne and Reginald Henry. Wadewayestanih. A Cayuga Teaching Grammar. Brantford, Ontario: Woodland Publishing, The Woodland Cultural Centre, 1984. By permission of Amos Key, Jr. and Carrie Dyck.

05. Laura Poitras, O'Say Can You See (still), 2001/2016. Two-channel digital video, color, sound. Image courtesy of the artist.

06. Estudio Teddy Cruz + Fonna Forman, The Medellin Diagram, 2016. Digital image.

07. Josh Begley, Best of Luck with the Wall (still), 2016. Video, 7 mins.

04

og

lS

Temisk-kaw-ming Deep open water

Deep water Maadaawaang At the confluence Mattawa

zaagaigan

e-mee-ay-gaming

KANÀ:TSO PAIL IN THE WATER GICHI-ZIIBI **BIG RIVER**

Biidaaweweng At where it is heard Gichi-nibiinsingapproaching


Zhaawanoge 60 Pointing to the south Waasaaksing Where it is reflecting ar

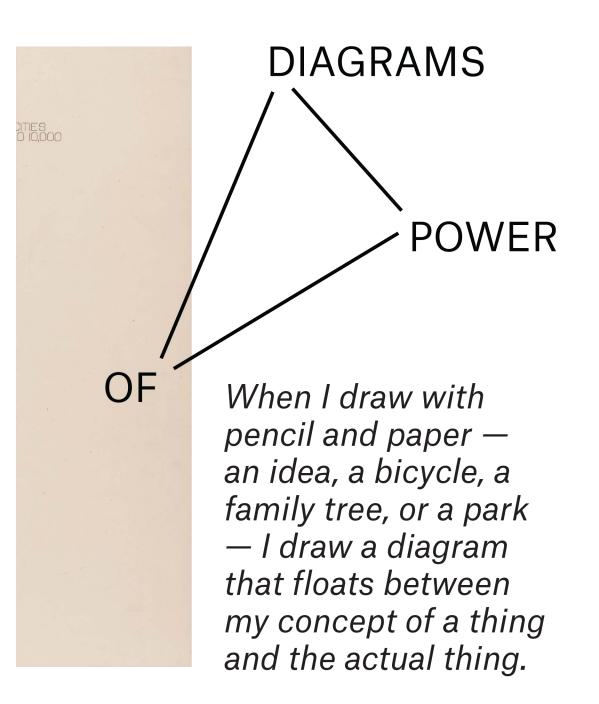
Big little-waters lake

gewaabikaang



Each designer, artist, cartographer, geographer, researcher and activist demonstrates a _____ment commit ______ to using this mode to tell inconvenient stories that upset and resist the status quo.





I draw it for myself to help me think and to help me communicate to others. My diagram represents what I know and/or what I want to be true. It uses lines, colour, text and information that I have gathered to put forth a vision of what I think is important. The word diagram comes from the Greek — to write through. A diagram is not just a collection of gestures on a plane. It is not a static object. Since it works to organize thoughts and facts about the world, a diagram creates an effect — when I write across a page or a screen, I also inscribe a line through a landscape or between members of a group.

This may be counterintuitive, but a diagram also describes a non-visual thing. It describes an arrangement of things that are felt. For example, I am situated in a map of relations that include an employer, students, regulations, physical buildings, etc. This can be thought of as an abstract machine where different and interchangeable parts may operate directly or indirectly with one another. What is important to note is that these are structures that are flexible and mutable, and that reproduce in different instances with slightly different parts. Visualization involves several processes like gathering data from people and things, sorting and analyzing and re-analyzing data, representing data in a tangible form such as a map or graph and, most importantly, circulating this artifact among different people, experts, or organizations. Thus, as a process, visualization arranges people and things.

It is through these two meanings of diagram that I come to the idea of a Diagram of Power. It is both a visual work that represents and communicates ideas or data as well as a process that arranges bodies and things. In both of these dimensions, I note the way in which power can be depicted and exercised. In other words, a diagram can be used to show how power is distributed and it can also be the actual way in which power is distributed.

Maps do this kind of work. They are used to understand the features of a landscape and its inhabitants. From the beginning, maps were used to communicate the understanding of an inhabited territory as well as to transport knowledge of a remote, newly discovered place to a central governing place. In this way, maps have often been used to control a space and dominate a people.

Visualizations and maps are often viewed as depictions of truths produced by scientific inquiry or statistical analysis conducted by experts in universities or governments — this is how they draw some of their power. We forget they can never be fully objective. I am reminded of how theorist Donna Haraway warns us of the god trick that maps (and visualizations) can perform. They have a tendency to make us think that they are beyond human and therefore beyond reproach. Yet, we must ask who is doing the representing? Are they made by an objective and omniscient being that only sees truth and therefore cannot lie? Or are they situated in a specific place with a specific knowledge and experience,

DIAGRAMS -



Laura Poitras, *O'Say Can You See* (still), 2001/2016. Two-channel digital video, color, sound. Image courtesy of the artist. and committed to a specific agenda — all of which guides the gathering of data, the premise of the analysis and the style of the visualization?

Rather than perform a god trick, **Diagrams** of Power speak from a position — they are situated and they work against representations that hide other stories and other realities. They take extra care of what and who is represented, and who does the representing.

Margaret Pearce's work, Coming Home to Indigenous Place Names in Canada, does precisely this. Margaret has designed a map of Indigenous place names in Canada. A radical project in the sense that it performs the root work of grounding us live within an Indigenous territory and knowledge. The radical work is also performed through the respect given to the traditional Indigenous knowledge keepers of place names. Margaret's map decentres the dominant idea of Canada as English and French coded territory by reinscribing the names that existed before settler colonization and continue to exist today. She assembles knowledge and thereby forms relations between herself as a cartographer and the many Indigenous communities throughout Turtle Island.

Laura Poitras' O'Say Can You See is another diagram performed. It sets up a relation between those who watch and those being watched. Laura helps us to see and perhaps feel part of the power relation that implicates us in the war on terror. The image of mourners gazing at the ruins at the 9/11 site in New York City are juxtaposed with the interrogation of a suspected terrorist. The two images are mapped on to each other and therefore imply a causal relationship. Do we relate to the bodies watching or the body being watched? This



01

01. Margaret Pearce, *Coming* Home to Indigenous Place Names in Canada, 2017. Map.

02. Forensic Architecture, *The Ayotzinapa Case: A Cartography of Violence* (still), 2017. Video, 18 min. 24 sec.





work and others prompts me to view mapping and visualization as media practices that act critically and not just affirmatively.

All the designers and artists in this exhibition either challenge a dominant idea or unearth hidden knowledge. They present evidence by assembling data, images and/or personal accounts into cohesive wholes to be explored. The arrangement of evidence is a task that diagrams, as visualizations, are particular adept at doing. *Ayotzinapa*, a work by Forensic Architecture, functions in this way as it assembles eyewitness accounts, social media posts, police reports and many other sources that relate to the disappearance and murder of 43 university students in Iguala, Mexico in 2014.

Part of acting critically involves resisting narratives used to displace, control, or forget. For example, the Argentine collective lconoclasistas, formed by Julia Risler and Pablo Ares, uses a mappa mundi (a medieval world map) to reverse a dominant understanding of ownership. In their work ¿A quién pertenece la tierra? / Who owns the land? they have made two strategic choices to resist deep-seated



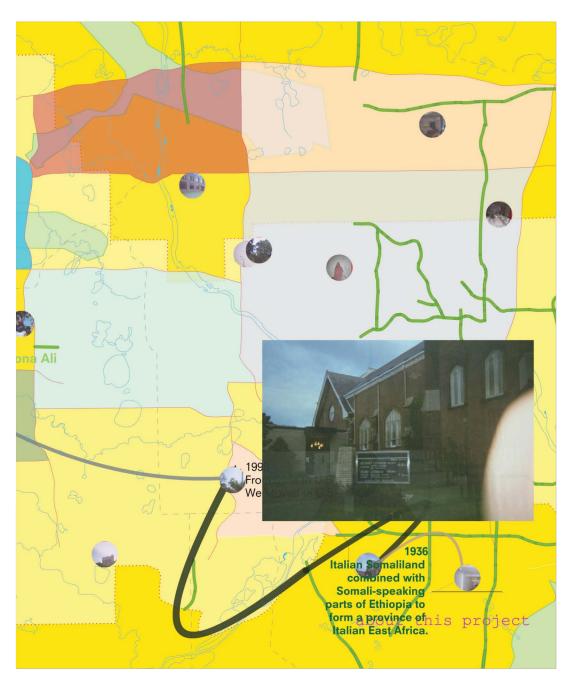
assumptions. First, they flip the North Pole and the South Pole in their map in order to challenge the intuition that north is up and south down - more precisely that the Global South is at the bottom of the Global North, a technique famously used by artist and theorist, Joaquín Torres-Garcia. Second, Iconoclasistas use what is commonly referred to as the Gall-Peters projection which includes the characteristic elongated look of land masses - an attempt to accurately represent countries of the Third World which are often depicted erroneously as equal in size to European countries. These strategies make sense to me as tools for radical pedagogy informed by their practice which revolves around the use of mapping in popular education, collaboration and communityled research. Their critical mappa mundi performs this function, it works as an educational tool to engage viewers and challenge unguestioned assumptions - in ¿A guién pertenece la tierra? / Who owns the land?, who owns what.

Ownership and relationships that form networks of power are complex and notoriously difficult things to make visible. Power through governmental or corporate entities, or through capital flow or military force, are largely felt when they intersect our everyday life but hard to see as lines of direct relations — especially at their global scale. Bureau d'études is not daunted by this scale or complexity and aims to make these connections through their *World Government* maps. Through successive iterations, they create more comprehensive documents of global finance and governmental control.

Maps are often good vehicles to engage comm

➤unity members and visualize their lived experience.





Julie Mehretu, *Minneapolis and Saint Paul are East African Cities* (still), 2003. Interactive website. Courtesy of the Walker Art Center, Minneapolis, USA. Visualizations of global scale dynamics can be complex and demand an analytical approach yet when I look at Julie Mehretu's work I find instead the aesthetic and expressive dimension of global movement, history and flows. I read her large-scale paintings and prints as both diagrams and as landscapes. They incorporate image as data to influence the structure and feeling of her works. Her marks on the canvas work as vectors and as trails of movement. Her drawings often evoke rudimentary maps of ambiguous entities in a territory either migrating or gathering. In contrast to these modes for which she is very well known, one of her works, Minneapolis and Saint Paul are East African Cities, is particularly interesting due to its digital, interactive and participatory nature. Working in collaboration with Ethiopian and Eritrean youth living in the USA, Julie mapped their stories onto the city's territory. While I find that there are visual similarities between this work and some of her more well-known works, there is also a conceptual bridge here that links her use of the diagram and map to evoke a feeling and insert a narrative. Participation in the mapping and telling of stories situated in a specific space also constitutes a diagram. In Julie's project, the diagram involved the represented, in this case the youth, in a process of representing, in this case the digital interactive map. This is an attempt to distribute power amongst the participants via their choices of what to tell and how to tell it.

Maps are often good vehicles to engage community members and visualize their lived experience. Groups like The Anti-Eviction Mapping Project, take a similar approach with their maps that tell the story of resisting displacement through geo-located data and survivor stories. In fact, they make participation even more meaningful by conducting other activities such as interviews, events, creating murals and zines. While the premise is a mapping project, this group, sponsored by the San Francisco Tenants Union, amplifies the positive effects of mapping and visualizing through activities directly aimed at representing and supporting residents.

Maps, diagrams and visualizations are both artifacts and processes. They are tools that tell a story, and create ways of bringing people and things together in the telling of that story. The outcomes are often visualized so that they can be viewed and inspected, but also performed so that they can be heard and felt. Evidence that other realities exist is presented through compelling forms. An exhibition like **Diagrams of Power** shows the wide variety of ways in which different people engage in this type of practice. Each designer, artist, cartographer, geographer, researcher and activist demonstrates a commitment to using this mode to tell inconvenient stories that upset and resist the status quo.

by Patricio Dávila

DIAGRAMS -

For an enhanced experience of the exhibition please visit our online platform: diagramsofpower.net

For more information on research dialogues and public events please visit: diagramsofpower.net/programs or ocadu.ca/onsite

Bio graphies

Joshua Akers

www.propertypraxis.org

Joshua Akers is an Assistant Professor of Geography and Urban and Regional Studies at the University of Michigan-Dearborn. He is the founder and director of the Urban Praxis Workshop and member of the Property Praxis Research Collective. Akers' research and writing examines the intersection of markets and policy and their material impacts on everyday life. This work has appeared in Environment and Planning A, Geoforum, International Journal of Urban and Regional Research, Urban Geography, Derive and Guernica.

The Anti-Eviction Mapping Project www.antievictionmap.com

Erin McElroy is the cofounder of the Anti-Eviction Mapping Project and the activistbased peer-reviewed Radical Housing Journal. She is a doctoral candidate in Feminist Studies at the University of California, Santa Cruz, focusing on techno imaginaries and postsocialist Romania and Silicon Valley. The Anti-Eviction Mapping Project is a data visualization, data analysis, and digital storytelling collective documenting dispossession and resistance upon gentrifying US landscapes.





Josh Begley, *Best of Luck with the Wall* (multiple stills), 2016. Video, 7 mins.

Josh Begley

joshbegley.com

Josh Begley is a data artist and app developer based in Brooklyn, New York. Begley is the director of two short films, *Best of Luck with the Wall* (2016) and Concussion Protocol (2018). His work has appeared in *The New Yorker, The New York Times, The Atlantic, The Guardian, New York Magazine,* the Whitney, the Met Breuer, the Museum of Modern Art, and the New Museum of Contemporary Art.

Joseph Beuys

Joseph Beuys (12 May 1921 - 23 January 1986) was a German Fluxus, happening, and performance artist as well as a sculptor, installation artist, graphic artist, art theorist, and pedagogue. His extensive work is grounded in concepts of humanism, social philosophy and anthroposophy; it culminates in his "extended definition of art" and the idea of social sculpture as a gesamtkunstwerk, for which he claimed a creative, participatory role in shaping society and politics. He is widely regarded as one of the most influential artists of the second half of the 20th century.

Vincent Brown

revolt.axismaps.com

Vincent Brown is the Charles Warren Professor of History and Professor of African and African American Studies and Director of the History Design Studio at Harvard



Map of the County of Cornwall (detail), 1763. TNA, CO 700/JAMAICA17. As part of Vincent Brown's Jamaican Slave Revolt, 2012. Interactive digital map.

University. He is a multi-media historian with a keen interest in the political implications of cultural practice. Brown is the author of *The Reaper's Garden: Death and Power in the World of Atlantic Slavery* (Harvard University Press, 2008) and producer of an audiovisual documentary about the anthropologist Melville J. Herskovits broadcast on the PBS series Independent Lens. He is currently writing a book about African diasporic warfare in the Americas.

Bureau d'études

bureaudetudes.org

Bureau d'études is an artist collective that lives and works in Saint Menoux, France. For 15 years, the group has developed research on the structures of power and capitalism. The group is currently working on a collective project on agriculture, commons and resymbolizing research: www. fermedelamhotte.fr.

Department of Unusual Certainties

wearedouc.com


The Department of Unusual Certainties' objective is to use thoughtful, research-driven design to inspire engagement and dialogue. They practice the tradition of pragmatism, strategically applying design in the physical world to affect the social good. In 2010, Department of Unusual Certainties started as a result of a shared need to ask questions about our everyday existence. This curiosity continues to grow and has manifested over the years through projects that traverse urban design, public art, education, cartography and social engagement.

W. E. B. Du Bois

Scholar and activist W.E.B. Du Bois was born on February 23, 1868, in Great Barrington, Massachusetts. In 1895, he became the first African American to earn a Ph.D. from Harvard University. Du Bois wrote extensively and was the best-known spokesperson for African-American rights during the first half of the 20th century. He co-founded the National Association for the Advancement of Colored People (N.A.A.C.P.) in 1909. Du Bois died in Ghana in 1963.

Estudio Teddy Cruz + Fonna Forman, *The Medellin Diagram* (detail), 2016. Digital image.

nequality first cted a new political agenda							PROCESSES 2. Designing Governance Medellín transformed municipal bureaucracy									INTERVENTIONS 3. Spatializing Citizensł Medellín built performative infrastructur				
	1.B Mediating urban conflict			1.C Cultivating a new civic imagination			2.A Assembling transparent and inclusive public management			2.B Integrating and redistributing knowledges and resources			2.C Bringing design intelligence into public policy			3.A Transgressing urban borders			3.B Creating public spaces that educ	
18 follo-dedered flat lases is restal in only	1.8.4 Roddia angletia sarrow tio paga biotean walikani penety	115 Melifico-ingini fic ety inn is prijery	1.83 Hold Tribellad dan d tepangan limitelia Report 2 anno d'An aly	14.7 Takifa kait sandara philotosi vidu sad- asis sajatashad kisiwatashik glaniga kagtara urkantak	133 Nobili sinsini ofer collisio pist of System	1.1.2 Holdis persod axial order act forcep police repression for through committy processe	20.1 for Boblinsten spoly-insector transversion of processed kommeny	112 Riddis called to bet width at multipal presense has areas Lais levelos	2A3 Baldia tatini intiktine/comption	21.4 Heldis printical becaused a dissequed apily	2.43 Bablis restative orgetact to tasilists addentito agintized planing	288 Holds featured manipel straters as f participatory processor participatory processor	2A1 Redition and transmission of pdfcommission of accertailty	143 Boldh repárat palla Instance indiction	215 Notific entrant proposite traction of the bandetice for oglidde or location	1A1 Bridle Brilledterpt ann for inspirad when Geige interaction	33.2 Bóðla pastváðisto nayisfað samailis við pilla vela	2.4.1 Hold To should distance Internet working and part areas to internet associativy	34.4 Bolds unietnied deze miel samter is etw.que	2.4.5 Biddlin descentized Cin ely farough sur systems of mobility
S followedged reperpending and desperpending and desperpending and followedges followedges followedges followedges followedges followedges followedges followedges followedges followedges followedges followedges followedges followedges followedges followedges followedges followedges followedges followedges followedges followedges followedges followedges followedges followedges followedges followedges followedges followedges followedges followedges followedges followedges followedges followedges followedges followedges followedges followedges followedges followedges followedges followedges followedges followedges followedges followedges followedges followedges followedges followedges followedges followedges followedges followedges followedges followedges followedges followedges followedges followedges followedges followedges followedges followedges followedges followedges followedges followedges followedges followedges followedges followedges followedges followedges followedges followedges followedges followedges followedges followedges followedges followedges followedges followedges followedges followedges followedges followedges followedges followedges followedges followedges followedges followedges followedges followedges followedges followedges followedges followedges followedges followedges followedges followedges followedges followedges followedges followedges followedges followedges followedges followedges followedges followedges followedges followedges followedges followedges followedges followedges followedges followedges followedges followedges followedges followedges followedges followedges followedges followedges followedges followedges followedges followedges followedges followedges followedges followedges followedges followedges followedges followedges followedges followedges followedges followedges followedges followedges followedges followedges followedges followedges followedges followedges followedges followedges followedges followedges followedges followedges followedges followedges followedges	183 Relatis baitmed relevianting letters recyclicited constraints rel bathations	LL7 Write enstraint a servaniclostent to garante pase ad deservey	1.2.1 Relation account of the internation of the memory	LLJ Tablis adheted reget for lease dipity	1.6.2 Nolefik prioritzed politic Challing	LL3 Robella konnel fran nomple el participatory nomeccion across Lato lesories	23.00 Holdla instal pills utily default inspells ideatestary	23.0 Koldis metod ner pilito institution tusket with seeking for example installer	1.1.1 Baldin considerts soldereits meided premiers	232 Biolifis reasoning pillis marganetics a transmit contactal project	233 Debils tradenal to reprivate in auto state polar attig	234 Mobile resided interfaces interfacions and better-up agong	223 Robin success of ever- outer priorities, localitys and some	199 Robb selected encroser photos banklys of neuros	217 Nobline-Endol phis mores level axialy repeable Endoped	LA.H Reklin impireta veterded odvažatim, aleptoppilla idrazivativo to setterd tispegnelity	b.1.1 for Babilits axial justice was not only alent enderstituting resources bet.doo reductivating Reactivity	881 Nekšis označtačta kontickigi kad osmany ad konksiga	bi 3 Bobla atransf far rights bin sty timpi a are pilla yan ayadı	EX.4 Medilis sisted paths infrastration or free entration of programming provinger
S folk-folketed multiplenes finnes folketer folkety	167 Belik amused Hers sik ator to eldente	1.1.0 Dolated signal acceptotions for path composition	1.61 Nobile embered is one isolational money	LLS Diffs second its entirept of elicomitant	1.2.11 Noi-Clin reconsists of a bistory of architecture between biory and indexty		233 Kelefi senergel pilk byrith makiyi roomo chulor	2.5.1 Robile di sti eteorei atice dege	2.42 Baldh summafile Adpyriateckie elderce's hoor'	213 North sygod bol wherdis is vehict who pring	22.4 Robins - protect for ely with contralis	225 Robin Ingentel Tage unkfordny v Biranifankf migliochash	2.5.5 Boldin senanted planing legicaritis for complex practice.ef commution	2.2.7 Roblin textformed International International International International International	223 Babila deigeal adus Deservati is saripto des hyspopi komplexity of the ally.	223 Robin circula chan pology of chantin to decomics for dy	bl.H Telefinational connelly-lood art to holf silomity function education	88.11 Nodific attictud a corr alizatilig adure, autor Dy with and alaxilia	M.C Dolla destal et ma taller pilacta explosi orien explosi	21.13 Noidih nemetet dikantiy to estad enemes of the testing
							223 Nobile comptetical inhostrative or a picture the social denity			DIAG	RAM	s —				2.2.3 Robility presented distriginal spaces and well processor	22.4 Robits supported of these bits contacts of process	113 Boldh marifol con- reger soldion to reger sold-commi- nal object/process	325 Rob II: Island artin davanlikip, skil anisty ald parentset	107 Boblik procesi elidentice programming that course i escaladelity our fino



Estudio Teddy Cruz + Fonna Forman estudioteddycruz.com

Teddy Cruz is a professor of Public Culture and Urbanization in the Department of Visual Arts at the University of California, San Diego, and Director of Urban Research in the UCSD Center on Global Justice. Fonna Forman is a professor of Political Theory and Founding Director of the Center on Global Justice at the University of California, San Diego. Cruz + Forman are principals in Estudio Teddy Cruz + Fonna Forman, a research-based political and architectural practice in San Diego. Blurring conventional boundaries between theory and practice, and transgressing the fields of architecture and urbanism, political theory and urban policy, visual arts and public culture, Cruz + Forman lead a variety of

urban research agendas and civic/public interventions in the San Diego-Tijuana border region and beyond. They will represent the United States in the 2018 Venice Architectural Biennale.

conoclasistas, Who

Owns the Land? (detail), 2017. Digital image.

Forensic Architecture

forensic-architecture.org

Forensic Architecture is a research agency based at Goldsmiths, University of London, consisting of architects, artists, filmmakers, journalists, software developers, scientists, lawyers, and an extended network of collaborators from a wide variety of fields and disciplines. Founded in 2010 by Eyal Weizman, Forensic Architecture is committed to the development and dissemination of new evidentiary

techniques. It undertakes advanced architectural and media investigations on behalf of international prosecutors, human rights and civil society groups, as well as political and environmental justice organizations, including Amnesty International, Human Rights Watch, B'tselem, Bureau of Investigative Journalism, and the UN, among others.

Iconoclasistas

iconoclasistas.net

Formed in 2006, Iconoclasistas is Pablo Ares and Julia Risler. Their projects combine graphic art, creative workshops and community-based research. Their works are offered online through Creative Commons licenses allowing free distribution and encouraging the creation of derivative works. Through the use of graphic devices and the design of several tools, lconoclasistas fosters critical reflection that supports resistance and transformation.

Julie Mehretu

In the age of globalization, Julie Mehretu has created a new form of history painting whose themes include identity, cultural history, geography, and personal narrative. Born in Addis Ababa, Ethiopia, raised in East Lansing, Michigan, educated in Rhode Island and Senegal, and she resides in New York City and Berlin. Her life experience is reflected in her visual vocabulary, which is drawn from maps, urban-planning grids, and architectural forms. These are combined to make dynamic, delicate paintings, drawings, and prints that blur the line between abstraction and figuration. Mehretu's art embodies the interconnected and complex character of the world.



Documentation of Lize Mogel's Performing Infrastructure: NYC Watershed workshop, 2017.

Lize Mogel publicgreen.com

Lize Mogel is an interdisciplinary artist and counter-cartographer. Her work intersects the fields of popular education, cultural production, public policy, and mapping. She creates maps and mappings that produce new understandings of social and political issues. She has mapped public parks in Los Angeles; future territorial disputes in the Arctic; and wastewater economies in New York City. She is co-editor of the book/map collection *An Atlas of Radical Cartography,* a project that significantly influenced the conversation and production around mapping and activism.

Ogimaa Mikana

Ogimaa Mikana is an artist collective founded by Susan Blight (Anishinaabe, Couchiching) and Hayden King (Anishinaabe, Gchi'mnissing) in January 2013. Through public art, site-specific intervention, and social practice, Ogimaa Mikana asserts Anishinaabe self-determination on the land and in the public sphere. Ogimaa Mikana has created new work for this exhibition with assistance from Eliana Macdonald and Margaret Pearce.

Margaret Pearce

Margaret Pearce is a cartographer and writer based in Rockland, Maine. Since 2006, she has dedicated herself to exploring and developing the expressive capacities of cartographic language to represent human experience and dialogues across cultures to decolonize narratives and empower silenced voices. Pearce has eighteen years of experience teaching cartographic design, map history and Indigenous geographies at the university level, most recently as Associate Professor of Geography at University of Kansas. She is enrolled Citizen Potawatomi Nation, and former president of the North American Cartographic Information Society.

Laura Poitras praxisfilms.org

Laura Poitras is a filmmaker, journalist and artist. CITIZENFOUR, the third installment of her post-9/11 Trilogy, won an Academy Award for Best Documentary, along with awards from the British Film Academy, Independent Spirit Awards, Director's Guild of America and others. She recently presented a series of immersive installations and new work for her solo exhibition, ASTRO NOISE (2016), at the Whitney Museum of American Art. Her reporting on NSA mass surveillance

based on Edward Snowden's disclosures won the George Polk Award for national security journalism, and shared in the 2014 Pulitzer Prize for Public Service. She is on the board of the Freedom of the Press Foundation, and is co-creator of the visual journalism project *Field of Vision*.

.aura Poitras, *O'Say Can You See* (still) 2001/2016. Two-channel digital video, solor, sound. Image courtesy of he artist.



Philippe Rekacewicz

visionscarto.net

Philippe Rekacewicz is a French geographer, cartographer and information designer and associate researcher at the University of Helsinki. With Philippe Rivière, he developed visionscarto.net, a research website dedicated to "radical and experimental cartography and geography." Rekacewicz follows issues such as demography, refugees and displaced persons, and migration and statelessness persons. He has worked on a number of projects bringing together cartography, art and politics, especially studying how communities and political or economic powers produce the cartographic vision of the territories on which they operate, and how they can manipulate those maps.

Visualizing Impact

visualizingimpact.org

Visualizing Impact is a laboratory for innovation at the intersection of data science, technology, and design. Visualizing Impact creates impactful tools highlighting critical social issues around the world.






Visualizing Impact, Palestine Shrinking, Expanding Israel, 2015 (updated 2017). Digital Image. Onsite Gallery offers powerful, thought-provoking exhibitions of art, design and digital media to stimulate conversations on critical issues facing Toronto and the world.

Contact-	199 Richmond St. W.					
	Toronto, ON, Canada					
	M5V 0H4					
	ocadu.ca/onsite					
	onsite@ocadu.ca					
	416-977-6000, Ext. 265					

Hours-Wednesday: noon to 8 p.m. Thursday and Friday: noon to 7 p.m. Saturday and Sunday: noon to 5 p.m.

Connect

with us-Facebook: facebook.com/OnsiteOCADU Instagram: @onsite_at_ocadu Twitter: @ONSITEatOCADU #onsitegallery



Diagrams of Power Public Workshops and Research Engagement

Social Sciences and Humanities Research Council of Canada

Conseil de recherches en Canadä sciences humaines du Canada

Gallery Furniture by:

